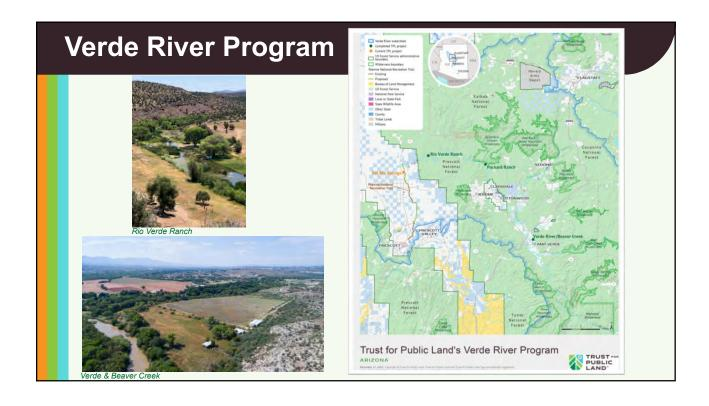


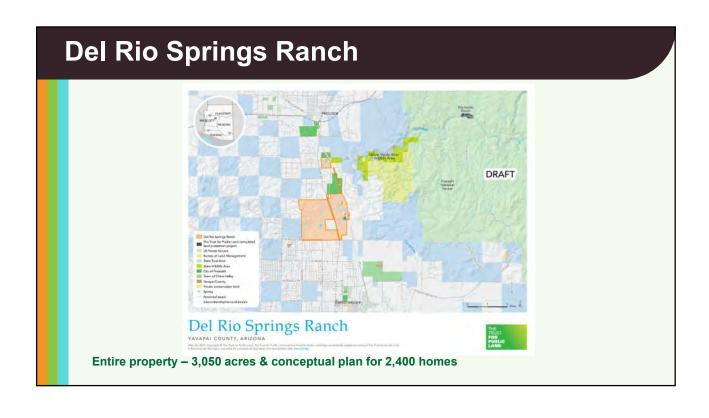


# **Trust for Public Land**

 Our mission is to create parks and protect land for people, creating healthy, livable communities for generations to come.









# Many project benefits....

### **Ecological protection**

- · Mile zero of Verde River
- · Preserve Sullivan Lake and Del Rio Springs
- Prevent 1,000+ homes & water usage

### Outdoor recreation

- New state park
- · Extend Peavine National Recreation Trail

### Historic preservation

- · Preserve & interprete multiple areas of historical buildings
- · First seat of Territory of Arizona government
- Interprete the history of area prior to dispossession of Native Peoples

### Economic benefits for rural communities

# **Peavine National Recreation Trail**



- One of few rails-to-trails in Arizona
- Can extend Trail for last five miles to reach the Verde River from Prescott
- Trail partners Yavapai Trail Association, State Parks & Town of Chino Valley

# Master planning initiative VI 18 International Control of the Con

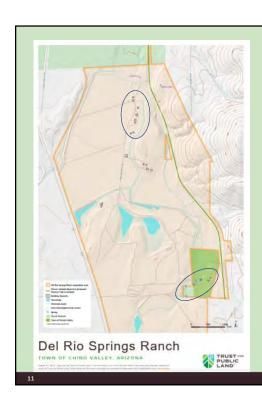
# **Project supporters**

- · Town of Chino Valley
- American Rivers
- Arizona State Parks & Trails
- AZ Sportsmen for Wildlife Conservation
- Audubon (Prescott Audubon Society)
- Back Country Horsemen of Central Arizona
- Central Yavapai Metro. Planning Organization
- · Chino Valley Historical Society
- Citizens Water Advocacy Group (CWAG)
- · City of Prescott Parks & Rec
- · Friends of the Verde River
- International Mountain Biking Assoc (IMBA)
- · Natural History Institute

· Nature Conservancy of Arizona

DRAFT MASTER PLAN

- · Prescott Creeks
- · Prescott College
- Save the Dells
- Sierra Club (Grand Canyon Chapter & Yavapai District)
- Town of Prescott Valley
- U.S. Forest Service (Prescott NF)
- · Yavapai County Flood Control District
- Yavapai County Board of Supervisors
- · Yavapai Trails Association



- Two groupings of historic building complexes
  - Fred Harvey Company buildings
  - Del Rio Springs buildings/well houses
  - Plus Sullivan Lake area



